

COMPREHENSIVE PLAN-Planning Board Updated
Phase 2 Update
Phase 3 –What's Coming Up

Gillian Phillips-Long Range Planning
Division Manager



#### **Planning Process**

Winter 2021-Spring 2022 Late Spring 2022-Fall 2022 Fall 2021 Fall 2022-Spring 2023 PHASE 1 PHASE 2 \* EXTENDED DUE TO COVID PHASE 3 PHASE 4 Launch Project Establish the Adopt Plan **Develop Policies** Prepare Public Hearing Vision and Goals and Strategies Branding/Website Draft of Plan **Assess Existing Conditions** Assess Future Growth Finalize Adopted Plan Identify Future Planning Evaluate Zoning to **Engagement Plans** Develop Land Use & Implement Plan Develop Plan Framework, Character Framework Vision, and Goals Draft Policies, Strategies, and Actions Input Opportunity Project Kickoff Input Opportunity Input Opportunity **Public Adoption** (Establish the (Affirm the Plan) Meetings and Meetings (Develop Policy Vision and Goals) Direction and Hearings (5) County & Priorities) Steering Steering Stakeholder Committee Committee Interviews Meetings Steering Meetings Committee

Meetings





#### **✓ PHASE 2 VISION AND GOALS-In Progress**

- Assessed existing conditions-Completed
  - Gathering information about existing conditions, including historical context
  - Draft Factbook completed
  - Draft Policy Guide completed
- Input Opportunity (Vision and Goals)-Completed
  - Helped identify future planning influences/issues
- Develop plan framework Vision and Goals-In Progress

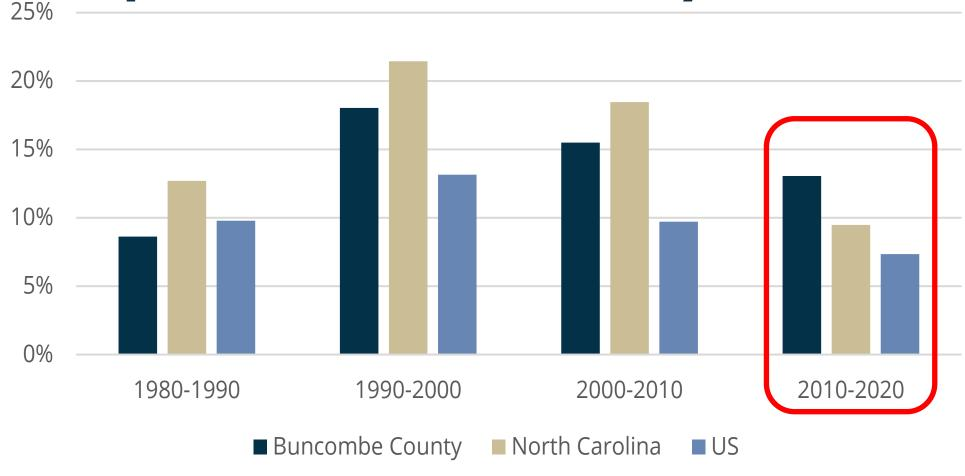


## PLANNING INFLUENCES

What trends and influences could affect Buncombe's future?



## Population Growth by Decade

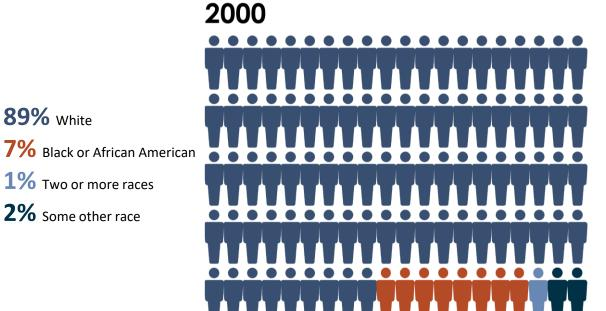


Buncombe's 2020 Population: 269,452





## Population Change by Race



**81%** White

**6%** Black or African American

**7%** Two or more races

**6%** Some other race

Total Population: 206,330

Total Population: 269,452



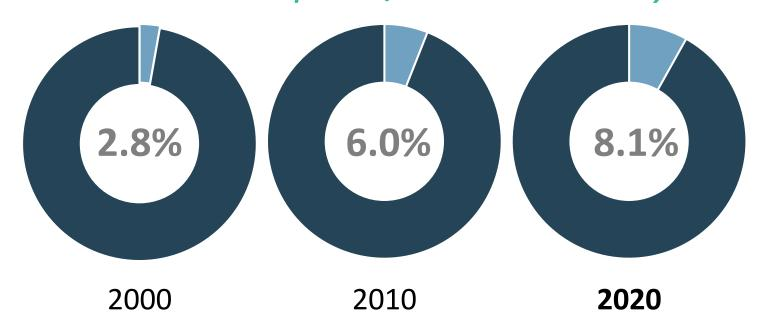




2020 U.S. Census

## Population Change by Ethnicity

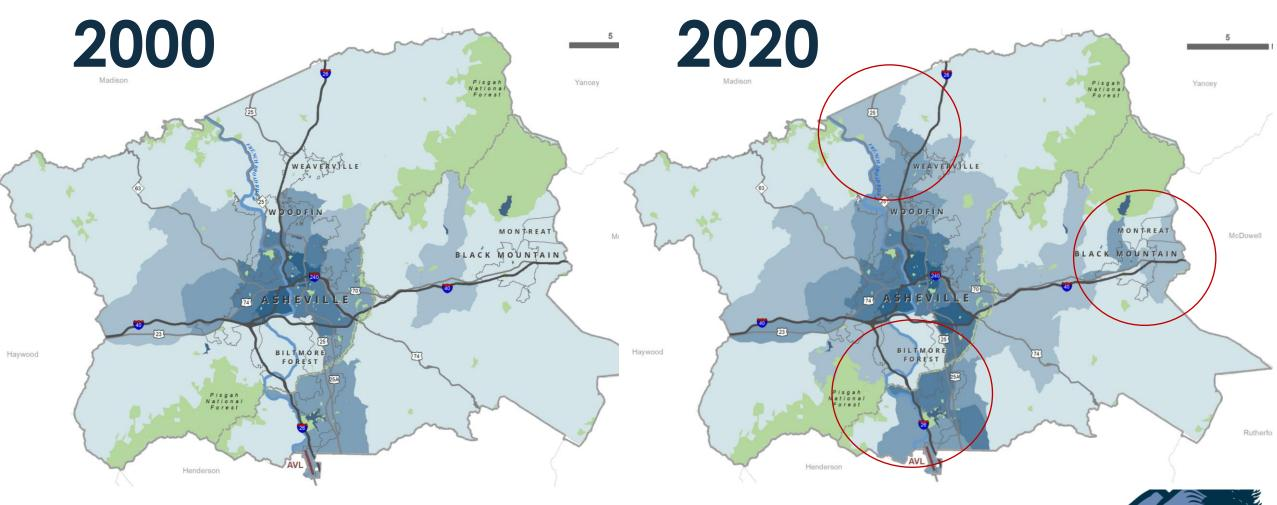
Percent Hispanic/Latino Ethnicity





2000, 2010, and 2020 U.S. Census

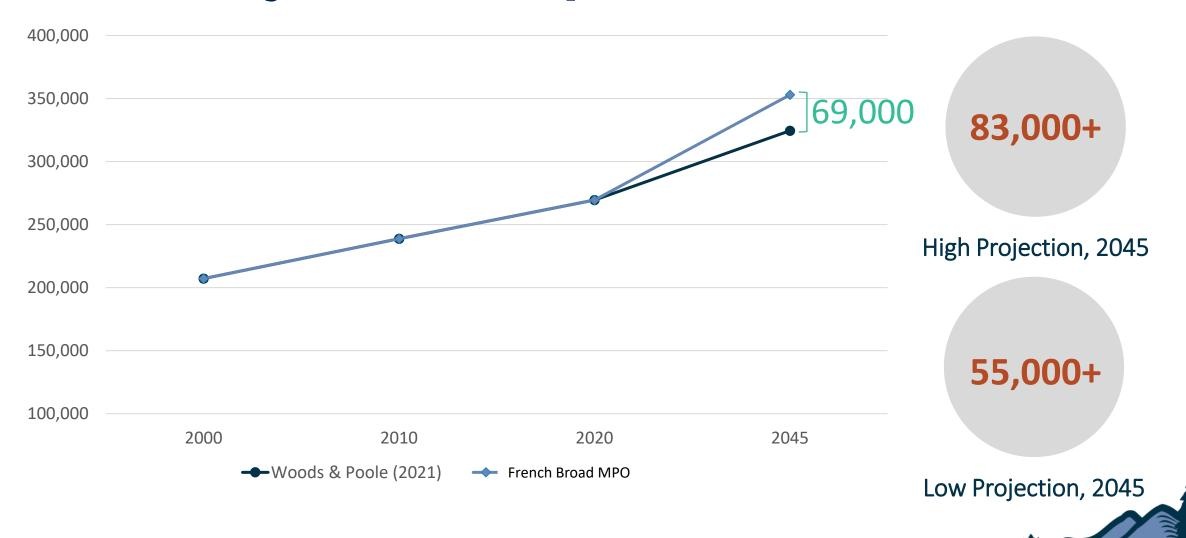
## **Population Density**



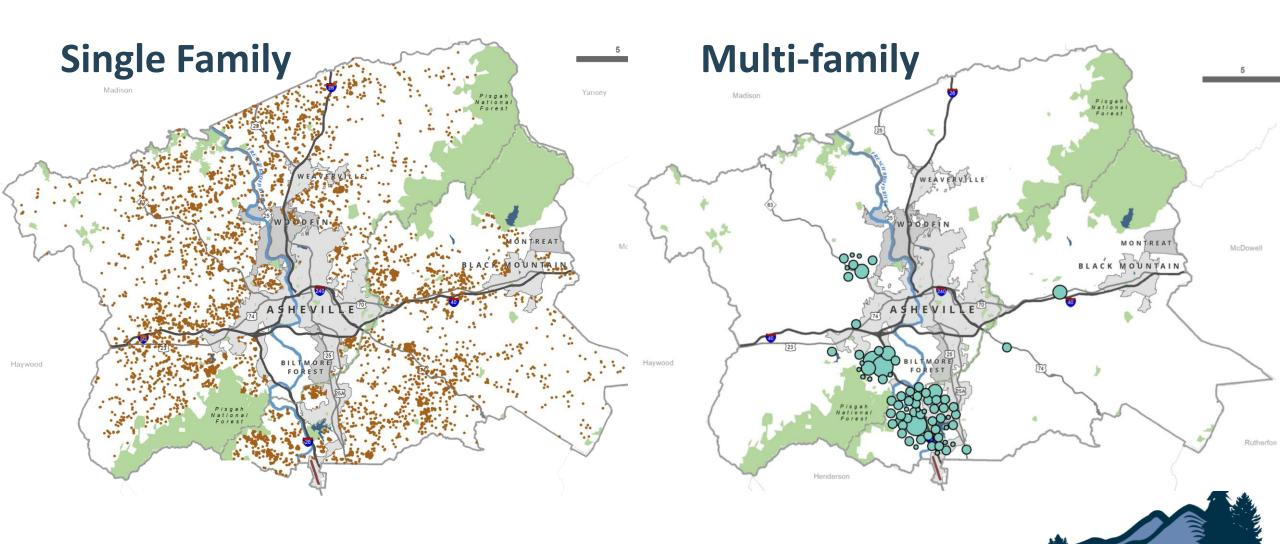
2000 and 2020 Census



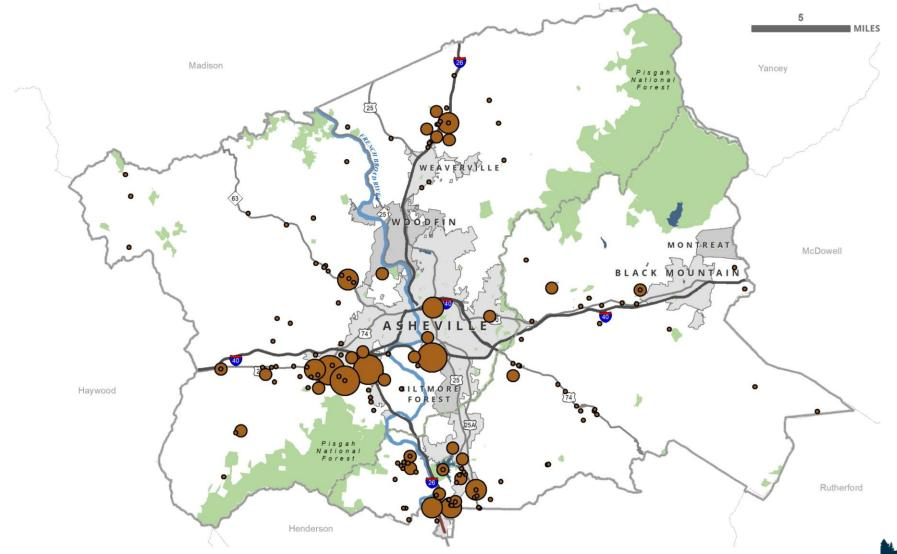
## **Projected Population Growth**



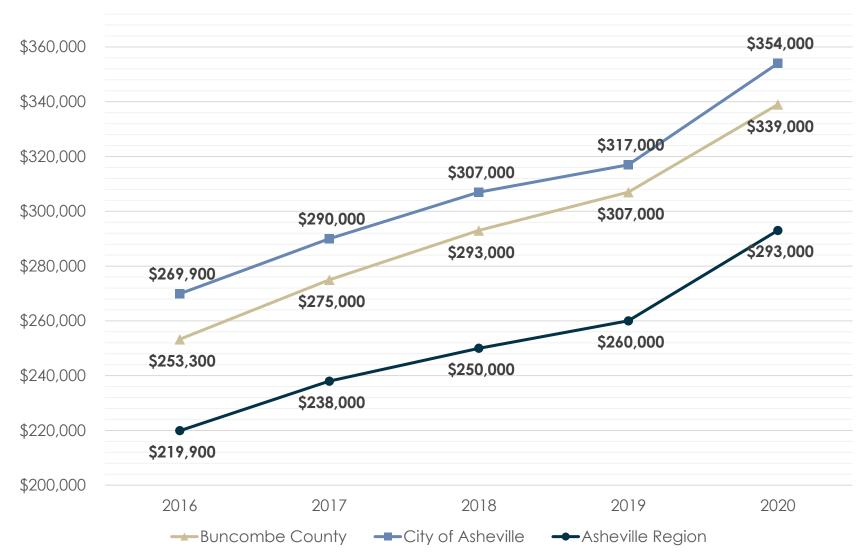
## New Housing Construction (2013 - 2021)



## New Commercial Construction (2013 - 2021)



### Median Home Sales

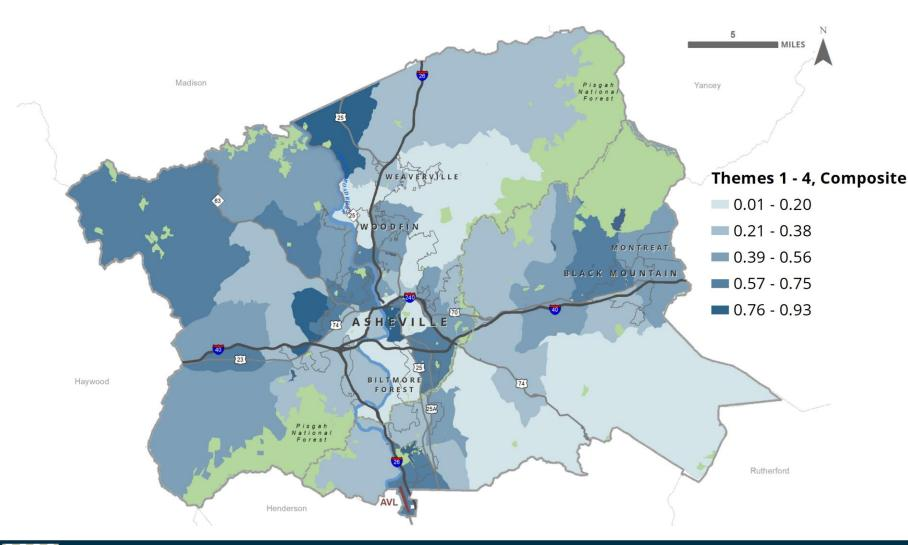


#### **COST BURDEN**

19,075

# of renter households paying more than 30% of income for rent

### **VULNERABILITY: CDC Social Vulnerability Index**





Socioeconomic Factors



Household
Composition &
Disability

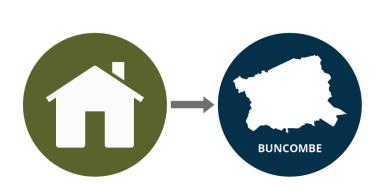


Language & Minority Status



Housing Type & Transportation

## **Commuting Patterns**



56,363

WORKER INFLOW (Live Elsewhere, Work in County)



77,932

LOCAL WORKERS
(Live and
Work in County)



36,075

WORKER OUTFLOW (Live in County, Work Elsewhere)

### Commuting Time

The mean travel time to work is about **20 minutes** for workers employed in Buncombe County.

# Commuting Distance

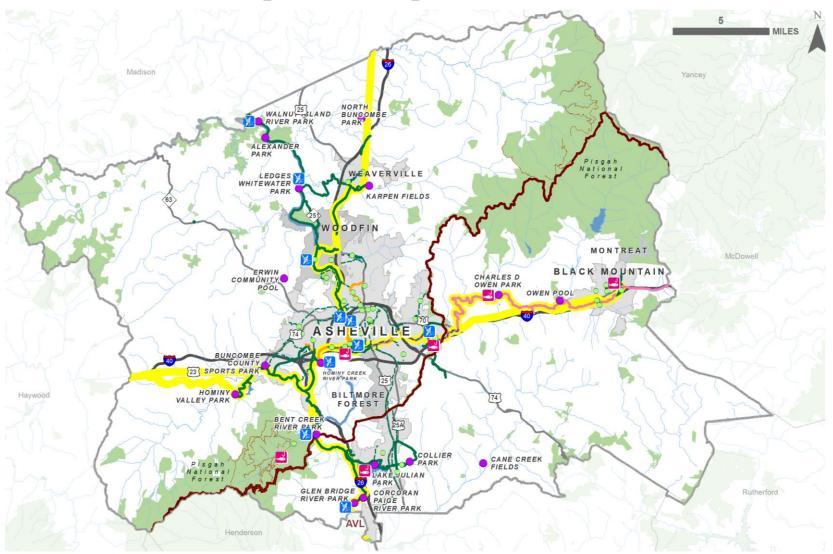


75% of workers





## Open Space and Recreation





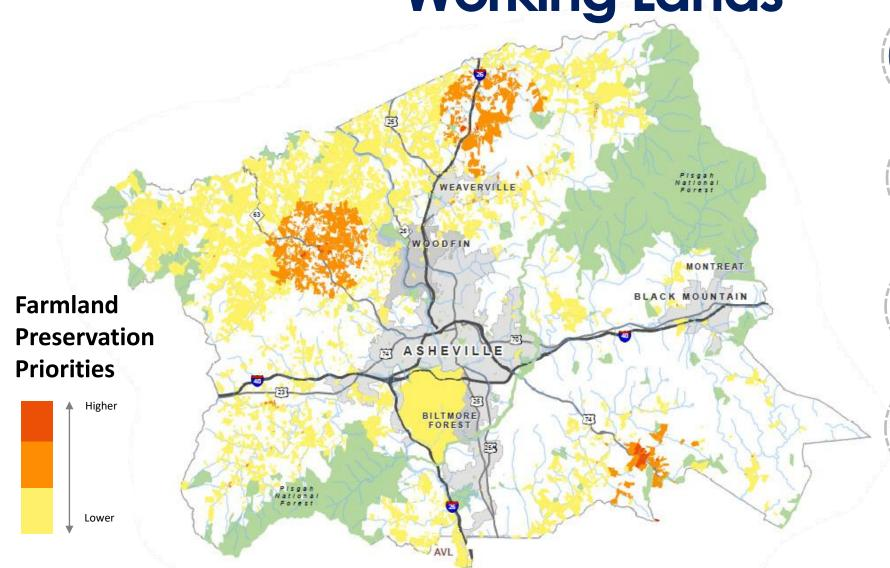








**Working Lands** 





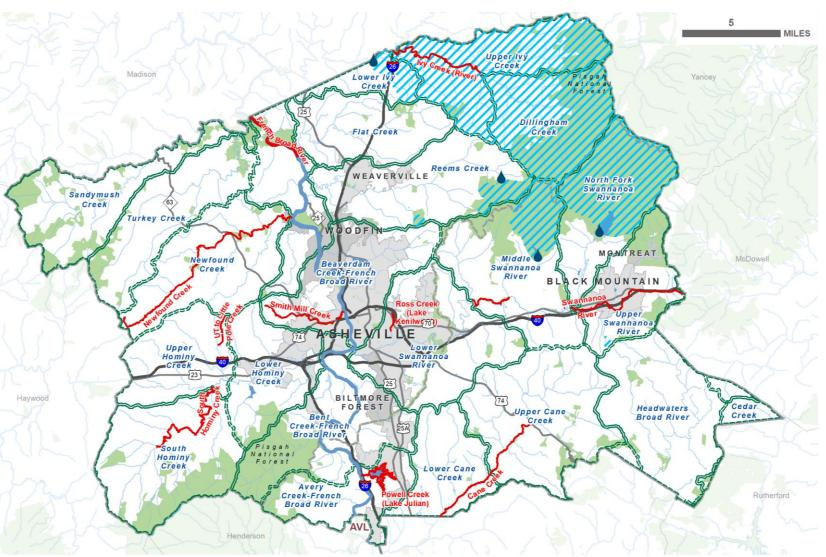
SUPPORTING FARMERS







#### **Water Resources**





- HUC 12 Watersheds (with labels)
- /// Drinking Water Supply Watersheds
- Lakes and Reservoirs
- Impaired Waterways
- French Broad River
- Major Streams
  - Public Water Supply Water Sources



## **Community Health**





**Buncombe Priority #1:** 

Mental Health



**Buncombe Priority #2:** 

Maternal/Birth Outcomes & Infant Mortality



## Sustainability



#### Planning for Holistic Sustainability



Buncombe County Renewable Energy Plan: reach

100% renewable energy for the community by 2042



If no action is taken, only **8.1%** of the community's electrical supply will come from renewable energies by 2042



## Hazard Mitigation and Resilience







Resilience




**Hazard Mitigation** 



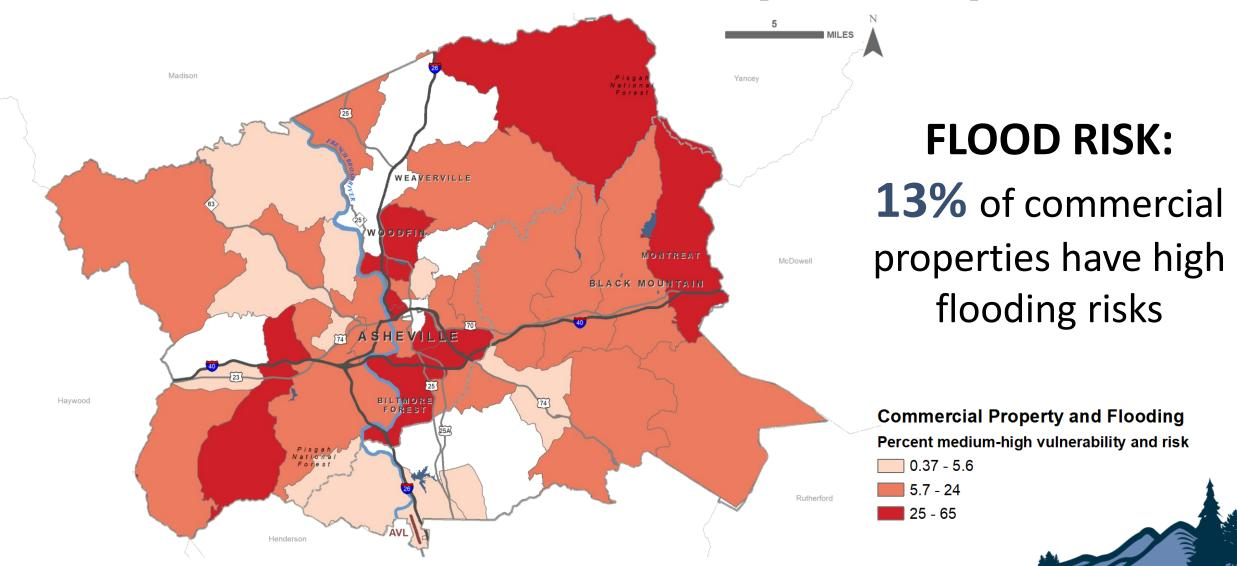
**Hazards** 



**Integration into Comprehensive Plan** 



## Hazard Vulnerability Example



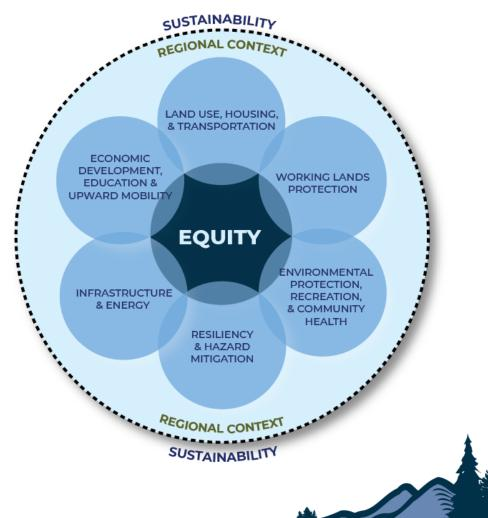
## Phase 2 Input Opportunity-Vision and Goals

What trends and influences could affect Buncombe's future?



## Phase 2 Input Activities

- Poll
- Priorities and Actions
- Mapping
- Stakeholder Survey



## Phase 2Input Opportunity Participation



1243

completed a portion or all of the Activities

347 attended meetings

592
kids
participated



127
Stakeholder surveys

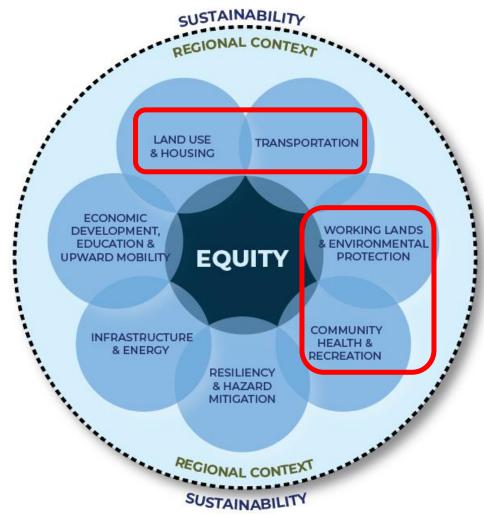
1321
Community

**Engagement Word Cloud** 

20 meetings and events



## Planning Topics (Revised)





# Phase 2 Preliminary Data

- What do you like most about Buncombe County?
  - Natural environment
  - People
- What are your biggest transportation needs/wants?
  - Better access to sidewalks, walking trails, greenways
- What should be the County's priorities for creating a more sustainable future for its people and businesses?
  - Support the development of housing affordable for all residents and local workers



# Phase 2 Preliminary Data (Themes)

Affordability



Green Design Growth Management


**DEVELOPMENT** 



#### **✓ PHASE 3 - DEVELOP POLICIES AND STRATEGIES**

- Late Spring 2022 Fall 2022
- Input Opportunity (Develop Policy Direction and Priorities)
  - Tentatively Mid June to beginning of September 2022
- Input Opportunity Affirm the Plan (Bring the Plan Out to the Community)





## **COMMENTS/QUESTIONS?**

