

## Sandy Hollar Farm Ph II - Easement Boundary Map



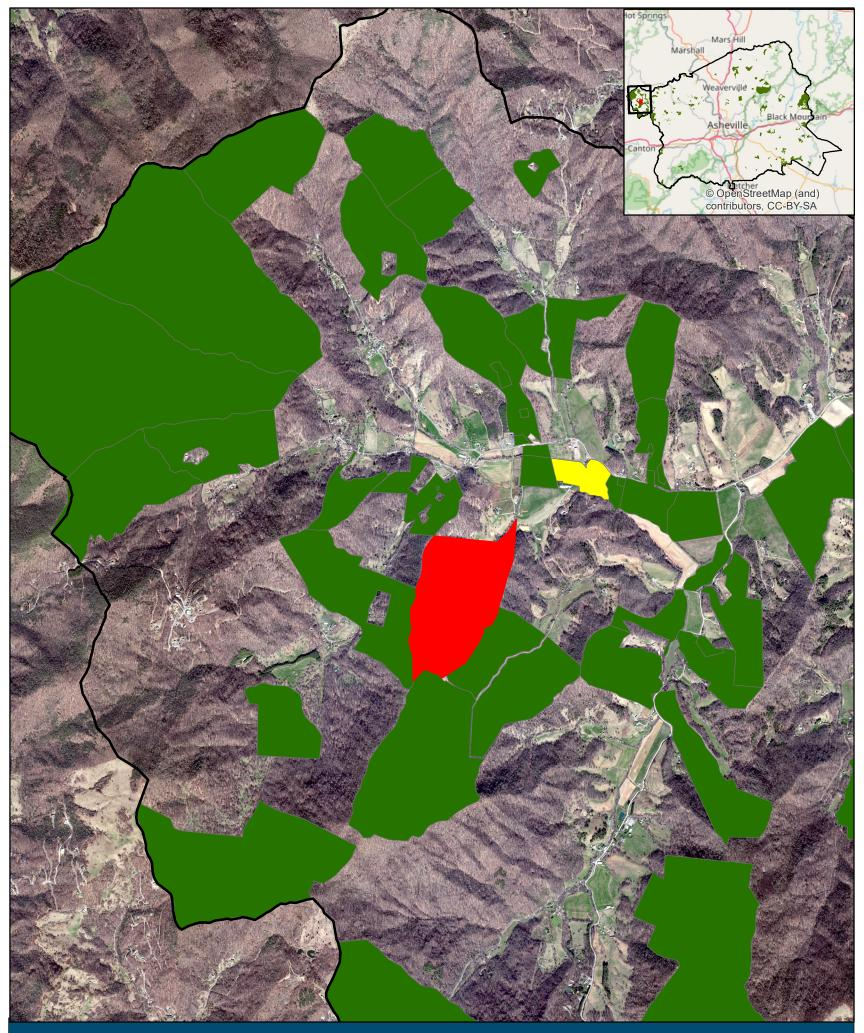
Easement Area, +/-150 acres County Boundaries

**Conservation Focus Areas** 




295 590 1,180 Feet

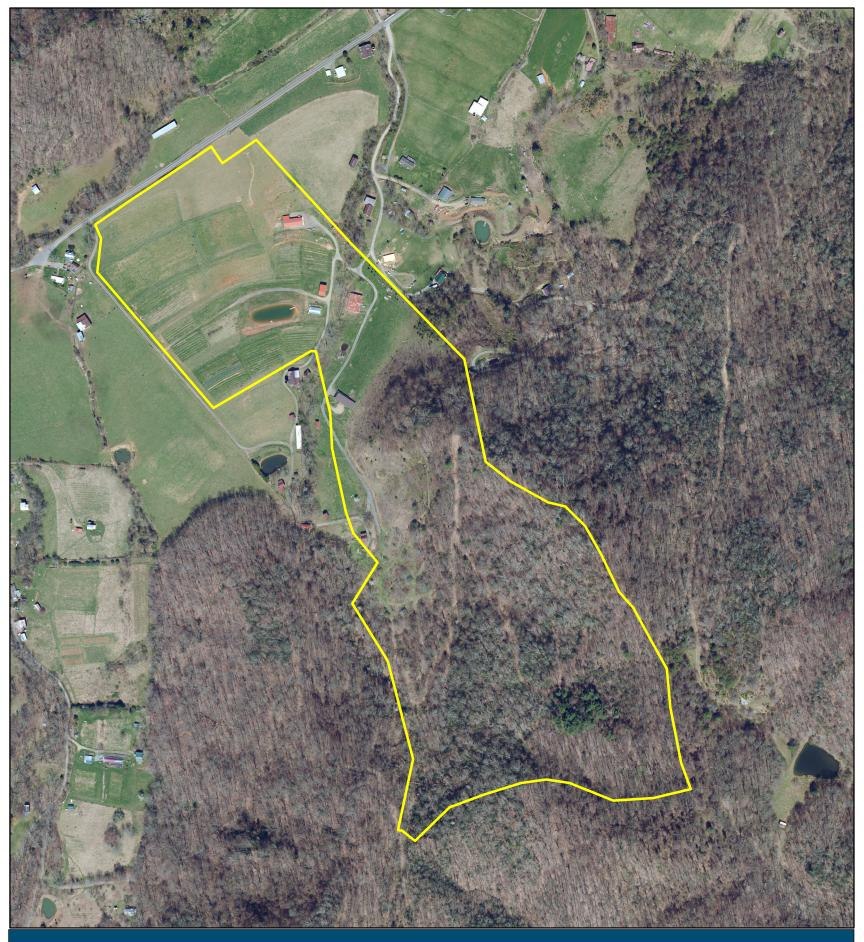
0



## Sandy Hollar Farm Conservation Easement - Proximity to Protected Lands

Splendor Valley (in the works) Easement Area, +/-150 acres Protected Land



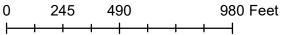


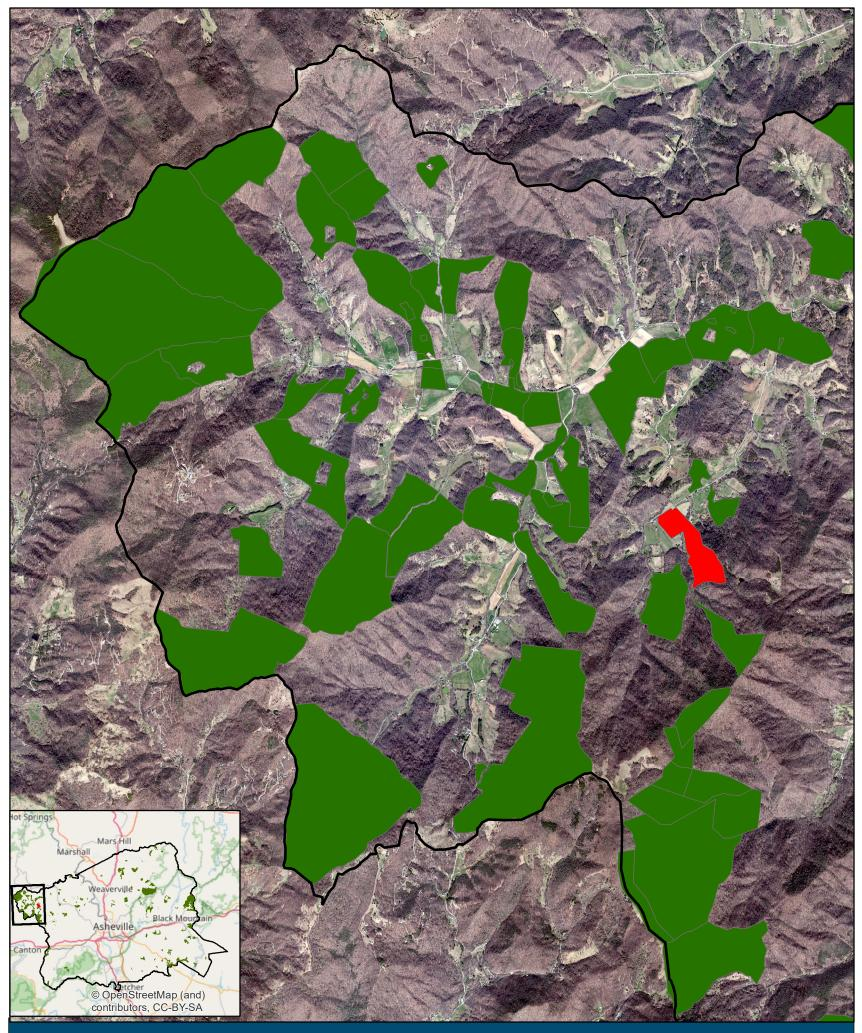
## Kestrel Herb Farm - Easement Boundary Map



Easement Area, +/-70.12 acres County Boundaries Conservation Focus Areas

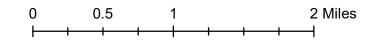




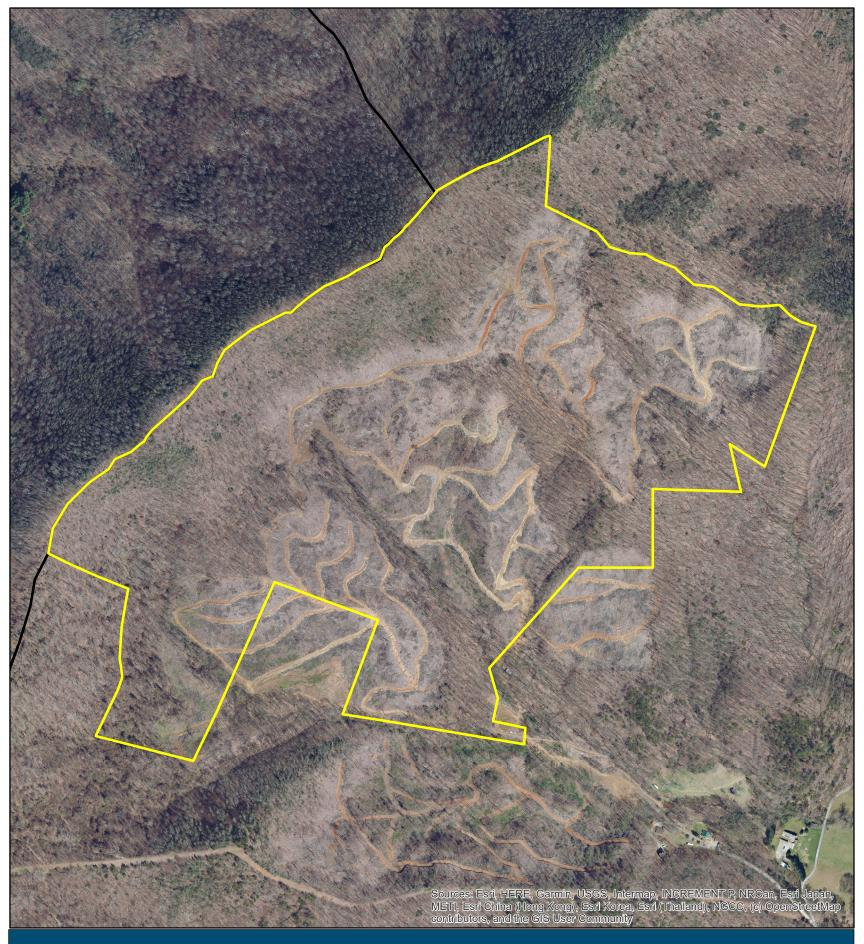


Kestrel Herb Farm Conservation Easement - Proximity to Protected Lands

Easement Area, +/-70.12 acres



N



## Battle Forest Conservation Easement Boundary Map



Easement Area, +/-167 acres County Boundaries Conservation Focus Areas



0 315 630 1,260 Feet